

## GIPPSLAND'S **REGIONS**



Just an hour's easy drive east of Melbourne you will begin to experience the beauty of Gippsland. There are few places in the world where you will find such an extraordinary diversity of landscapes. From snow-capped mountains to lush rolling hills, rugged coastlines and wide sandy beaches, there is something to inspire us all.

For visitor information visit inspiredbygippsland.com.au

Visitor Information Centre locations and phone numbers can be found on the final pages of this brochure.



Victoria's parks are more accessible than ever.

Wilsons Promontory National Park and Cape Conran Coastal Park now have accommodation and equipment to make it easier for people with a disability and their families and carers to enjoy their stay.

Cabins are equipped with ramps, electric high low beds and accessible bathrooms. A personal hoist is also available free of charge.

Visitors can also use all-terrain wheelchairs to access the stunning beaches or the parks' spectacular trails. These are also available at the Grampians and Point Nepean National Parks.

To plan your next park adventure call Parks Victoria on 13 1963 or visit www.parks.vic.gov.au and search by park.







Gippsland boasts a diverse range of accessible visitor experiences that are welcoming and inclusive of people of all ages and abilities, people with a disability, seniors and parents with young children.

Whether you are seeking a family holiday, an indulgent short break or weekend getaway, Gippsland has a place for you to stay and enjoy. From the mountains to the sea you'll find accessible services, accommodation, dining, attractions and experiences as well as accessible walks, tracks, trails and beaches. Take the time to explore, make your own discoveries and stay longer to be truly inspired by the diversity of Gippsland.

For more holiday inspiration visit inspiredbygippsland.com.au

Please note: Maps and distances provided in this brochure are indicative only. Please ensure you obtain a detailed map and information before commencing your route.

#### **CONTENTS**



ACCESSIBLE GIPPSLAND	7
GUIDE TO SYMBOLS	7

BASS COAST	9
Services	10
Accommodation	П
Attractions and Experiences	12
Dining	13
Walks, Tracks and Trails	14
Beaches	15

BAW BAW	6
Services	17
Accommodation	17
Attractions and Experiences	17
Dining	19
Walks, Tracks and Trails	19

EAST GIPPSLAND	20
Services	21
Accommodation	22
Attractions and Experiences	23
Dining	24
Walks, Tracks and Trails	25
Beaches	26
	26

KNOW BEFORE YOU GO	8
VISITOR INFORMATION CENTRES	42

27
28
29
29
30

PROM COUNTRY	32
Services	33
Accommodation	33
Dining	34
Attractions & Experience	35
Walks, Tracks and Trails	35
Beaches	36

37
. 38
. 38
. 39
. 40
. 40

#### ACCESSIBLE GIPPSLAND

All tourism experiences included in this brochure meet the following minimum access criteria:

- I. Accessible parking designated accessible parking bay or sufficient space for a person with limited mobility including wheelchair users, to park and access their vehicle.
- 2. Clear accessible path of travel to entrance clear and accessible pathway to entrance avoiding hazards such as street furniture or building features.
- 3. Accessible entrance a level threshold (no steps) to the main entrance including easy to open door/s.
- **4.** Adequate circulation space for a person with limited mobility including wheelchair users, to move around freely inside and outside.
- **5.** Accessible toilet facilities designated accessible toilet facility for a person with limited mobility, including wheelchair users.
- **6.** Accessible room (for accommodation) level threshold entry, adequate circulation space and designated accessible bathroom for a person with limited mobility, including wheelchair users.

Some experiences meet accessibility requirements above the minimum critera. Visitors are encouraged to contact businesses directly if they have specific access requirements.

#### **GUIDE TO SYMBOLS**



Access for people with limited mobility including wheelchair users



Access for people who are blind or have low vision



Assistive Listening Systems transmit amplified sound via hearing aids, headsets or other devices



Volume Control Telephone



Closed Captioning (CC) (commonly known as subtitles)



Accessible Print



The Communication Access Symbol identifies places where people are respectful and responsive to individuals with communication difficulties, and where strategies and resources are used to support successful communication.



Telephone Typewriter (TTY)

Telephone for communication with and between deaf, hard of hearing, speech impaired and/or hearing, persons.



Victorian Accredited Visitor Information Centre

#### KNOW BEFORE YOU GO

#### The National Relay Service (NRS) 133 677

An Australian wide phone service.

If you are deaf or have a hearing or speech impairment you can make your Gippsland holiday inquiries to the tourism experiences listed in the brochure via the NRS on **133 677** or internet relay call **www.relayservice.gov.au** at no additional charge.

#### **Contacting emergency services**

If you find yourself in an emergency which is either life threatening or where time is critical, you can contact fire services, police or ambulance:

- by TTY dial **106**
- via NRS on 133 677 or internet relay call www.relayservice.gov.au and ask for Triple Zero (000), or
- By ordinary phone dial **1800 555 727** and ask for Triple Zero (**000**).

#### **Mobile Phones**

Be aware that mobile phones may not work in some remote parts of Gippsland.

# Accessibility of Beaches, Walks, Tracks and Trails

Accessibility in the outdoors can be affected by weather conditions. Contact the local Visitor Information Centre to discuss whether the pathways and conditions are right for you.

#### National Parks

If visiting a national park always check with Parks Victoria before travelling for up to date information on the status of tracks and any relevant warnings.

www.parks.vic.gov.au 13 19 63

#### Be safe around and on the water

Most water-related accidents can be avoided by knowing how to stay safe and following a few simple guidelines:

- Always swim between the red and yellow flags on the beach
- Always supervise children near water
- Never swim alone
- Know how to identify a rip current
- Pay attention to warnings and information signs
- Look before you leap and never turn your back on the sea
- Have lifejackets for all on board a boat
- Do not drink alcohol and either swim, surf, fish from the rocks or operate a boat.

#### **Gippsland wide services**

PUBLIC TRANSPORT VICTORIA 1800 800 007 www.ptv.vic.gov.au

# TRAVELLERS AID 03 9654 2600

#### www.travellersaid.org.au

Travellers Aid Australia centres offer support services and transport information for passengers, particularly people with access needs. There are two main centres in the Melbourne CBD.

#### V/LINE

#### www.vline.com.au

V/Line provides long haul and Gippsland regional accessible train and coach services.



Just 90 minutes from Melbourne, the picturesque Bass Coast awaits. Stunnin surf beaches and laidback coastal village vibes see visitors flocking to experience this haven for water-based activities.



SERVICES BASS COA

#### SOUTH COAST BUS & PHILLIP ISLAND BUS

44-46 The Concourse, Cowes, Phillip Island 6 Webb Drive, Wonthaggi 03 5952 2500

www.southcoastbus.com.au

Accessible buses.



#### PHILLIP ISLAND TAXIS

44-46 The Concourse, Cowes, Phillip Island 03 5952 2200

www.phillipislandtaxis.com.au

Accessible taxis.



#### ALL TERRAIN WHEELCHAIRS

HIPPOCAMPE

Inverloch Visitor Information Centre
16 A'Beckett Street, Inverloch
1300 762 433

Phillip Island Visitor Information Centre 895 Phillip Island Road, Newhaven, Phillip Island 1300 366 422

www.basscoast.vic.gov.au

Available free of charge. Packs into a transportable bag.

#### WANDERER

Focus on Lifestyle Factory 3, 17-19 The Concourse, Cowes, Phillip Island 03 5952 3352

Wonthaggi Visitor Information Centre I Bent Street (Corner Bass Highway), Wonthaggi I300 854 334

www.basscoast.vic.gov.au

Available free of charge. Can be dismantled for transportation in a large vehicle.

#### **HOSPITALITY KIT**

Phillip Island Visitor Information Centre 895 Phillip Island Road, Newhaven, Phillip Island 1300 366 422

www.basscoast.vic.gov.au

Available free of charge. Portable aides and equipment to increase the comfort and safety for visitors who are deaf or hard of hearing using accommodation services.

#### **FOCUS ON LIFESTYLE**

Factory 3, 17-19 The Concourse, Cowes, Phillip Island 03 5952 3352

Mobility aids and lifestyle products.



#### **ACCESS RESOURCES**

Bass Coast Shire Council 76 McBride Avenue, Wonthaggi 1300 BCOAST (226 278) or (03) 5671 2211 www.basscoast.vic.gov.au

A range of detailed access resources and guides for tourism experiences in Bass Coast.

#### **ACCOMMODATION**

#### WHEELIES REST

I72 Smiths Beach Road, Smiths Beach,Phillip Island03 9320 9550

www.wheeliesrest.org

Comprises a fully self-contained holiday house and separate unit, purpose built for wheelchair access, located close to Smiths Beach.

#### ALVINA HOLIDAY COTTAGES

422 Ventnor Road, Ventnor, Phillip Island 03 5956 8416

www.alvina.com.au

Five fully self contained 2 and 3 bedroom cottages purpose built for wheelchair access, on 15 acres.



#### **RACV INVERLOCH RESORT**

70 Cape Paterson-Inverloch Road, Inverloch 03 5674 0000

www.racv.com.au

A range of designated accessible luxury accommodation options including ocean view rooms, villas and deluxe cabins with views over Bass Strait and Anderson Inlet.

#### RIPPLES N TONIC

5 Silverleaves Avenue, Silverleaves, Phillip Island 0439 699 933

www.ripplesntonic.com.au

Fully self contained designated accessible holiday house, located on the beach front at Silverleaves Beach.

#### INVERLOCH VIEWS ACCOMMODATION

2/9 Scarborough Street, Inverloch 0407 100 070

www.inverlochviews.com

Fully self contained designated accessible luxury boutique holiday apartment, located near Anderson Inlet.



#### THE ISLAND ACCOMMODATION


The Big Wave Complex 10-12 Phillip Island Tourist Road, Newhaven Phillip Island 03 5956 6123

www.theislandaccommodation.com.au

Purpose built eco-friendly accommodation complex with a range of designated accessible rooms all with a shared designated accessible bathroom.







#### PHILLIP ISLAND NATURE PARKS

03 5951 2800

www.penguins.org.au

#### **Churchill Island**

246 Samuel Amess Drive, Churchill Island. Phillip Island

Enjoy farm activities, explore the historical grounds and soak up the tranguil scenery.



#### **Koala Conservation Centre**

1810 Phillip Island Tourist Road, Cowes, Phillip Island

Explore the eucalypt woodland and come 'face-toface' with koalas in their natural habitat.



#### **Nobbies Centre**

1320 Ventnor Road, Summerlands, Phillip Island

Offering spectacular coastal scenery, viewing of the offshore seal colony at Seal Rocks and nesting seabird colonies.



1019 Ventnor Road, Summerlands, Phillip Island

Experience the magic of watching penguins emerging from the sea at sunset and waddling across the beach to their sand dune burrows.

#### NATIONAL VIETNAM VETERANS MUSEUM

25 Veterans Drive, Newhaven, Philip Island 03 5956 6400

#### www.vietnamvetsmuseum.org

A unique Museum which seeks to remember, interpret and understand the experience of the veterans of the Vietnam War and the enduring impact of the war on society.



#### STATE COAL MINE, WONTHAGGI

19 Garden Street, Wonthaggi 03 5672 3053

#### www.parks.vic.gov.au

The only historic coal mine experience in the Southern Hemisphere, offering interactive fun and interest for the whole family both above and below ground.



#### MARU KOALA & ANIMAL PARK

1650 Bass Highway, Grantville 03 5678 8548

#### www.marukoalapark.com.au

An award winning and family fun attraction providing the opportunity to have close encounters with a range of Australian animals.

#### RHYLL TROUT & BUSH TUCKER FARM

30 Rhyll-Newhaven Road, Rhyll, Phillip Island 03 5956 9255

#### www.rhylltroutandbushtucker.com.au

Fish for rainbow trout and learn about the local bush tucker.



#### PHILLIP ISLAND TEN PIN BOWLING & ENTERTAINMENT CENTRE

91-97 Settlement Road, Cowes, Phillip Island 03 5952 3977

#### www.pitenpin.com.au

DINING

Catering for all ages, abilities and standards with ten pin bowling, pool tables and a 'Lazer Zone'. 悠

ATTRACTIONS AND EXPERIENCES



#### HARRY'S ON THE ESPLANADE

Level I/I7 The Esplanade, Cowes Phillip Island 03 5952 6226 www.harrysrestaurant.com.au



#### YOUKI'S LICENSED JAPANESE TAPAS BAR

97 Church Street, Cowes, Phillip Island 03 5952 3339

www.youkis.com.au



#### THE FORESHORE RESTAURANT

II Beach Road, Rhyll, Phillip Island 03 5956 9520

www.theforeshore.com.au



#### SILVERWATER RESORT WATERMARK RESTAURANT

17 Potters Hill Road, San Remo 1800 033 403

www.silverwaterresort.com.au



#### MANNA GUM AT BROADBEACH

5 Lindsay Close, Inverloch 03 5674 1199

www.manna-gum.com.au



#### PHILLIP ISLAND RSL

225-243 Thompson Avenue, Cowes, Phillip 03 5952 1004

www.birsl.com.au



#### WONTHAGGI WORKMEN'S CLUB

75 Graham Street, Wonthaggi 03 5672 1083

www.wonthaggiworkmens.com




#### THE WONTHAGGI CLUB

16 McBride Avenue, Wonthaggi 03 5672 1007

www.wonthaggiclub.com.au





WALKS, TRACKS AND TRAILS

BASS COAST

BEACHES

#### CHURCHILL ISLAND WALKING TRACKS

Distance: North Point Loop Track 2.5km return

Distance: Island Loop Track 5km return

Start/Finish: Churchill Island Visitor Information

Centre

Tracks comprise of compacted gravel and offer magnificent views across Western Port. Designated accessible car parking and toilet available.

#### INVERLOCH FORESHORE WALKING TRACK

Distance: 2.5km one way

Start/Finish: Cuttriss to Abbott Streets, Inverloch

Wide concrete pathway along the Inverloch foreshore providing views across Anderson Inlet and links to town. Designated accessible car parking and toilets available.

#### NOBBIES UPPER BOARDWALKS

Distance: 700m return

Start/Finish: Nobbies Visitors Centre, 1320 Ventnor

Road, Summerlands, Phillip Island

Enjoy spectacular coastal viewing from the boardwalks and lookout points to Seal Rocks. Designated accessible car parking and toilets available.

#### WONTHAGGI WETLANDS WALKING TRACK

Distance: 2km return

Start/Finish: Wonthaggi Visitor Information Centre, I Bent Street (corner Bass Highway), Wonthaggi Scenic trail over boardwalks and compacted gravel tracks with bird watching opportunities. Designated accessible car parking and toilet available.

## RHYLL MANGROVE BOARDWALK AND WALKING TRACK

Distance: Green Loop I.2Km return Start/Finish: Conservation Hill Car Park, Cowes-Rhyll Road, Rhyll, Phillip Island

The track comprises of compacted gravel and timber boardwalks and provides good bird observing opportunities. Ample car parking and designated accessible toilet.

#### **BASS COAST RAIL TRAIL**

Distance: 17 kms one way

Start/Finish: Wonthaggi Visitor Information Centre, I Bent Street (corner Bass Highway), Wonthaggi or Anderson Bus Interchange, Bass Highway, Anderson

The only coastal rail trail in Australia! The trail comprises mostly of fine gravel and crosses through coastal and farmland areas and the townships of Dalyston and Kilcunda. Designated accessible car parking and toilet.

#### SMITHS BEACH

Smiths Beach Road, Smiths Beach, Phillip Island

A beautiful and very popular surf beach which has I to 3 foot waves. Designated accessible car parking and toilet available.



#### ANDERSON INLET

Rotary Centenary Park, Ramsey Boulevard, Inverloch

Enjoy long walks on compact sand at low tide, fishing or rock pooling. Designated accessible car parking and toilets available.



#### **WOOLAMAI BEACH**

Woolamai Beach Road, Cape Woolamai, Phillip Island

Longest, most exposed and renowned surf beach on Phillip Island and home to Woolamai Surf Life Saving Club (SLSC). Designated accessible car parking and toilet.



14 | inspiredbygippsland.com.au

BAW BAW

Experience the natural beauty of Baw Baw. Discover breathtaking scenery, adventure, quaint villages and witness history come to life!



#### **SERVICES**

#### ATTRACTIONS AND EXPERIENCES

#### WEST GIPPSLAND TAXIS PTY LTD

I Smith Street, Warragul 03 5623 2318

Servicing all areas including Warragul, Drouin, Trafalgar and Neerim South. Wheelchair accessible vehicles available.

#### 03 5628 9584 www.alpinetroutfarm.com.au

Open daily from 9.30am – 5.00pm

115 Mt Baw Baw Tourist Road, Noojee

Free Entry

Bring the kids along for a family day out fishing for trout and salmon. Accessible fishing located at the tanks and barbeque facilities are available to cook up your catch.



#### **ACCOMMODATION**

WALHALLA'S STAR HOTEL Main Road, Walhalla

03 5165 6262

www.starhotel.com.au

The Star Hotel provides luxury accommodation and quality restaurant dining in a relaxed atmosphere in the heart of beautiful Walhalla. The hotel has four ground floor rooms and one purpose built accessible room.



#### WARRAGUL VIEWS MOTOR INN

50 Rulemont Road, Warragul 03 5623 5222

www.warragulviewsmotorinn.com.au

Just one hour from Melbourne, Warragul Views Motor in offers spacious and modern accommodation with one wheelchair accessible room available.



#### **BURKE STREET PARK**

**ALPINE TROUT FARM** 

Burke Street, Warragul 03 5624 2411

Burke Street Park features play and multi sensory equipment including a Liberty Swing for people with limited mobility. It also offers accessible pathways, seating and a picnic shelter.

#### DARNUM MUSICAL VILLAGE

14 Stuart Street, Darnum 03 5627 8235

www.darnummusicalvillage.com.au

Open daily from 10:00am

The Darnum Musical Village is a unique experience that showcases collections of musical instruments dating through the ages.

ATTRACTIONS AND EXPERIENCES

#### DINING WALKS. TRACKS AND TRAILS

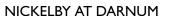
#### MT BAW BAW ALPINE RESORT ADAPTIVE SNOWSPORTS PROGRAM

32 Currawong Rd, Mt Baw Baw, Victoria 03 5165 1136

#### www.mountbawbaw.com.au

Open daily during the winter season.

The Adaptive Snowsports Program enables individuals with physical, sensory and intellectual disabilities to learn to ski and have fun in the snow. The resort has instructors trained and experienced to teach adaptive snowsports and specialist adaptive ski equipment including a Sit Ski to enable individuals with limited mobility to ski the mountain.



308 Darnum Shady Creek Road, Darnum 03 5627 8121

#### www.nickelbyatdarnum.com.au

Open Wed-Sun 10:00am to 5:00pm and Public Holidays.

Nickelby at Darnum is a working Alpaca farm where you can meet the animals and browse the gift store for an array of Alpaca wool products.



#### TOWN AND COUNTRY GALLERY

Service Lane, III Princes Highway, Yarragon 03 5634 2229

#### www.townandcountrygallery.com.au

Open daily from 10:00am

This award winning gallery showcases a unique and ever-changing array of fine art and handcrafted works by Australian artisans.



#### WALHALLA GOLDFIELDS RAILWAY

Walhalla Station, Walhalla 03 5165 6280

#### www.walhallarail.com.au

Open all seasons. Check website for details. The Walhalla Goldfields Railway provides access to a nature based experience in Stringer's Gorge for people with limited mobility. Ramps onto the train make boarding easy for all visitors.



#### WARRAGUL CIVIC PARK

Civic Place, Warragul 03 5624 2411

Warragul Civic park is a stunning park in the heart of Warragul. With two playgrounds, a rotunda, a water fountain lake and immaculate gardens. The park is easily accessible from sealed paths, with plenty of parking.



#### WEST GIPPSLAND ARTS CENTRE, WARRAGUL

Civic Place, Warragul 03 5624 2456

#### www.wgac.com.au

West Gippsland Arts Centre is a major performing arts, cultural and community centre presenting a wide variety of performances, events and festivals. Designated wheelchair spaces are available in the first four rows of the theatre and a hearing-assistance loop connecting with hearing appliances is available. Book ahead and check the website for details and upcoming events.







#### **BRANDY CREEK WINERY**

570 Buln Buln Road, Drouin East 03 5625 4498

www.brandycreekwines.com.au



#### **SCENE AT PARNASSUS**

180 Lardners Track, Drouin East 03 5626 8522

www.sceneatparnassus.com.au



#### THE OUTPOST RETREAT AND TRADING POST

38 Loch Valley Road, Noojee 03 5628 9669

www.theoutpostretreat.com



#### WARRAGUL COUNTRY CLUB

41 Sutton Street, Warragul 03 5623 2135

www.warragulcountryclub.com.au



#### WILD DOG WINERY

Warragul-Korumburra Road, Warragul 03 5623 2211

www.wilddogwinery.com



#### WARRAGUL DOWNTOWNER

55 Victoria Street, Warragul 03 5623 1520

www.warraguldowntowner.com.au



#### TWO TOWNS TRAIL

Distance: 8km one way

Start/Finish: Civic Park Drouin to Rotary Park

Warragul

Wide concrete pathway linking the two towns of Drouin and Warragul. The track offers views to the Baw Baw and Strzelecki Ranges. Trail links with

Linear Park Trail at Warragul end.

#### LOCH VALLEY TRAMWAY WALK

Distance: 5km return

Start/Finish: McCarthy Spur Road, Noojee

Follows the course of one of the historic tramlines in Noojee through rainforest, ferns and mountain ash trees. Seating located at several points on the track.





**EAST GIPPSLAND** 

East Gippsland boasts spectacular scenery, rugged alpine and coastal landscapes, the magnificent Croajingolong National Park and the Gippsland Lakes.



SERVICES EAST GIPPSLAND

#### ALL-TERRAIN WHEELCHAIRS

Cape Conran Coastal Park Cabins and Camping Yeerung Road, Cape Conran 03 5154 8438

www.parks.vic.gov.au www.conran.net.au

Free hire for park visitors.

All-terrain wheelchairs are available for adults and children with significant physical disabilities to explore the great outdoors. The chairs are suited for sandy and semi rough tracks, making it easier to access the many stunning trails at Cape Conran. A TrailRider chair is also available and is suited for adults and older children. Best access to the beach using the chair is at Sailors Grave Day Visitor Area.

#### **ACCESSIBILITY EQUIPMENT**

Cape Conran Coastal Park Cabins and Camping Yeerung Road, Cape Conran 03 5154 8438

www.parks.vic.gov.au www.conran.net.au

Free hire for park visitors.

A range of special equipment is available for the park accommodation at Cape Conran Coastal Park to make your stay more comfortable.

#### Accessibility Equipment includes:

- Mobile Personal Hoist (Model 205EE) and general purpose head support slings
- Shower Commode Chair with swing-up arms
- Adjustable Toilet Seat Raiser
- Arm Chair and Utility Chair with adjustable height feature
- An electric high/low bed with a knee break feature available in Cabin No3.

# DISABLED PARKING BROCHURE 03 5152 3444

#### www.eastgippsland.vic.gov.au

This detailed accessible parking brochure for East Gippsland is available at East Gippsland Visitor Information Centres and online.

#### **HOSPITALITY KIT**

Bairnsdale Visitor Information Centre 240 Main Street, Bairnsdale 1800 637 060

The kit is designed to support the comfort and safety of people who are deaf or hard of hearing when accessing accommodation/ public venues by providing a range of accessible hearing resources available to hire.

**ACCOMMODATION** EAST GIPPSLAND

#### ARKENSTONE COTTAGE

926 Stephenson Road, Tambo Upper 03 5156 4317

www.arkenstone.com.au

Access for people with limited mobility including wheelchair users.



#### BAIRNSDALE MOTEL.COM

42 Great Alpine Road, Bairnsdale 03 5152 1933

www.bairnsdalemotel.com.au

Bairnsdale Motel is a modern motel accommodation on edge of town. The spacious motel offers one accessible room.

#### **COULL WATERS**

31 Maurice Avenue, Mallacoota 03 5158 0551

www.coullwaters.com.au

This accessible apartment is conveniently located at the front of the block and is a single level apartment with three bedrooms, a bathroom, an open plan living area and large kitchen.

#### LAZY ACRE LOG CABINS 35 Roadknight Street, Lakes Entrance 03 5155 1323

www.lazyacre.com

Lazy Acre offers one accessible log cabin set in established gardens and an easy walk to the Lakes Entrance Footbridge. Detailed access information available on website.

#### CAPE CONRAN CABIN I

Cape Conran Coastal Park Cabins and Camping Yeerung Road, Cape Conran 03 5154 8438

www.parks.vic.gov.au

www.conran.net.au

Self-contained cabin with kitchen and bathroom facilities. It has an accessible entrance and has bathroom facilities suitable for most wheelchairs. The cabin is built on a slight slope with disabled parking available in front of the cabin.

#### CAPE CONRAN WILDERNESS RETREAT

Cape Conran Coastal Park Cabins and Camping Yeerung Road, Cape Conran 03 5154 8438

www.barks.vic.gov.au www.conran.net.au

This one bedroom compartment and a living area is opened up to create one large accessible room. The gradient of the path may be challenging for some manual chair operators and carers. Call ahead.

## ķέ

#### **FAGLE POINT COTTAGES**

90 Iones Road, Eagle Point 03 5156 0065

www.eaglepointcottages.com.au

Eagle Point Cottages offers two purpose built cottages which are specially designed for people with disabilities. Disability aids are also available.

#### **ACCOMMODATION**

#### **BAIRNSDALE INTERNATIONAL**

355 Main Street, Bairnsdale 03 5152 8300

#### www.bairnsdaleinternational.com.au

Bairnsdale International offers three accessible rooms, a restaurant and bar. Maisey's Restaurant located at the Bairnsdale International is wheelchair accessible

#### WATERFRONT RETREAT AT WATTLE POINT 200 Wattle Point Road, Forge Creek 03 5157 7517

www.wattlepointholiday.com.au

Stay in four star secluded cedar cabins overlooking sea lakes or nestled in acres of pristine Banksia, Wattle and Eucalypt forest. Despatch and Beluga cabins are both fully accessible self-contained cabins.

#### LAKE TYRES CAMP AND CARAVAN PARK

558 Beach Road Lake Tyers (03) 5156 5530

www.laketyerscaravanpark.com.au



## EAST GIPPSLAND ALL ABILITIES PLAYGROUND

**ATTRACTIONS & EXPERIENCES** 

Davison Oval, Park Street, Bairnsdale (between Princes Highway and McLeod Street) Entry to the playground car park via Macleod Street East Gippsland Shire Council 5153 9500 www.eastgippsland.vic.gov.au

The East Gippsland All Abilities Playground is a fully accessible playground that has toilet and car parking amenities. Access for people with limited mobility including wheelchair users.

#### LAKES ENTRANCE GALLERY

6 Gray Street, Lakes Entrance 03 5155 2980

Diverse range local/Australian artworks and locally made products. Limited edition prints and artists equipment sales. Well laid out spacious gallery on single level.





Accessible GIPPSLAND | 23 22 | inspiredbygippsland.com.au

DINING EAST GIPPSLAND

#### FERRYMANS SEAFOOD CAFÉ

Middle Boat Harbour, The Esplanade, Lakes Entrance 03 5155 3000

www.ferrymans.com.au

Access via lift.



#### NEW LEAF CAFÉ

19 Dalmahoy Street, Bairnsdale 03 5150 1132



#### NULLAMUNJIE OLIVE OIL & PRESSING SHED CAFE

290 Bindi Road, Tongio 0434 120 900 or 03 5159 4455 www.nullamunjie.com.au



#### RSL BAIRNSDALE

2 Forge Creek Road, Bairnsdale 03 5152 3928 www.rslbairnsdale.com.au



#### THE BAIRNSDALE CLUB

68 Nicholson Street, Bairnsdale 03 5152 4301



#### SPORTING AND CONVENTION CENTRE

117 Great Alpine Road, Bairnsdale 03 5152 5242



#### HENDO'S CAFÉ

81 Main Street, Bairnsdale 03 5152 6742



#### LAKES ENTRANCE BOWLS CLUB

Cnr. Rowe and Bulmer Street, Lakes Entrance 03 5155 3578

www.lakesbowls.com.au



#### LAKES SPORTING AND COMMUNITY CLUB

38 Church St, Lakes Entrance 03 5155 3500

www.thelakes-scc.com.au



#### **BAIRNSDALE BOWLS CLUB**

54 Grant Street, Bairnsdale 03 5152 3796

www.bairnsdalebowls.com.au



#### **BOATHOUSE RESTAURANT**

II-I3 Esplanade, Paynesville 03 5156 0071



#### WALKS, TRACKS AND TRAILS

## LAKES ENTRANCE FORESHORE WALK AND FOOTBRIDGE

The Esplanade, Lakes Entrance Distance: 2.7km one way

Start: Footbridge, Lakes Entrance

Finish: Just before Short Street, Lakes Entrance

Flat paved heritage linked waterside walk through town and along back lake.



#### **SNOWY RIVER ESTUARY WALK**

Marlo Coastal Reserve, Jorgenson St, Marlo

Distance: 5.1km one way Start: Jorgensen Street Marlo

Finish: Mots Beach

The walk provides breathtaking elevated views of the estuary, river mouth and excellent vantage points to observe birdlife and other inhabitants in the backwaters and wetlands. There are stairs to access the beach. Parking is available along the walk until Mill Street and also at Mots Beach car park. Accessible toilet available at Marlo playground at the start of the walk.

#### MITCHELL RIVER WALK

(Port to Lind Bridge) & Bairnsdale Accessible Jetty Mitchell Port Road, Bairnsdale

Riverside picturesque flat and shady walk along slow flowing riverfront with accessible jetty for boat access.



#### SUNSET COVE WALK, PAYNESVILLE

Sunset Drive, Paynesville Start and Finish: Paynesville Craft Shop to (Ikm past) Sunset Cove.





EAST GIPPSLAND

BEACHES EAST GIPPSLAND

#### BETKA BEACH, MALLACOOTA

The mouth of the Betka River, Betka Road

Betka Beach is a beautiful sheltered beach beside Betka River that is perfect for children and families. The beach also has excellent picnic, lookout and toilet facilities. The beach is not patrolled.




## LAKES ENTRANCE MAIN BEACH AND SURF LIFESAVING CLUB

Located over the Lakes Entrance footbridge.

The Main Beach is an ideal beach for family activities. A beach Wheelchair (ring to confirm suitability and availability 03 51551333), Kiosk and accessible toilets are available at the Surf Club. The beach is patrolled only in summer. Stay between the flags at all times and avoid the rips.

#### MALLACOOTA LAKESIDE SHARED PATHWAY Start and Finish: The Information Shed, Mallacoota Pier.

5.4km of easy walking around the bottom lake. The pathway reveals a stunning lakeside walk with boardwalks, pathways, fishing platforms and bird viewing areas.



LATROBE CITY

Just 90 minutes from Melbourne, you'll find adventure or relaxation, events and history, fine local food and wine and quality accommodation options.



**SERVICES** LATROBE CITY

44 Kay Street, Traralgon 1300 303 770

**AUSTRALIAN HOME CARE** 

e: reception-gippslandvic@ahcs.org.au



#### CALVARY COMMUNITY CARE

Gippsland Service Centre 213A Princes Drive, Morwell 1300 660022

e: info@calvarycare.org.au

Services include respite, personal, private, 24 hour and overnight care, transport, homecare and case management.



#### SOUTHERN CROSS CARE

Gippsland Region Care Packages 241 Princes Drive, Morwell 03 5133 0277

e: hcpgippsland@sccv.org.au

Services include respite, personal, homecare and case management.



#### VISTA COMMUNITY SUPPORT - GIPPSLAND

58-60 Commercial Road, Morwell 03 5135 4300

hcpgippsland@sccv.org.au



#### **GMS REHABILITATION**

154 Princes Highway, Traralgon 03 5176 1238

www.gmsrehab.com.au

GMS Rehabilitation offers a selection of rehabilitation equipment for purchase and hire for visitors to the region. 站

#### LATROBE VALLEY BUS LINES 03 5134 2055 www.lvbl.com.au

Latrobe Valley Bus Lines provides bus services between and within the towns in the Latrobe Valley. Almost all services are wheelchair accessible. check timetable for details and book ahead.



#### LATROBE CITY TAXI SERVICES

All Taxi services have wheelchair accessible vehicles.

Morwell Taxis 03 5134 4772 Moe City Taxis 03 5127 5191 Traralgon Taxis 03 5174 6511

Churchill Taxis 03 5122 1000



#### **ACCOMMODATION**

#### **BRIDGES ON ARGYLE**

84-90 Argyle Street, Traralgon 03 5116 7800

#### www.bridgesonargyle.com.au

Bridges on Argyle is a four star accommodation in Traralgon's CBD located just 500m away from the main street. Two accessible rooms, one on ground floor and one accessible by lift.



#### **CENTURY INN**

5 Airfield Road and Cnr Princes Highway, Traralgon 03 5173 9400

#### www.centuryinn.com.au

Modern motel with three accessible rooms. restaurant / cafe and convention centre.



#### **OUALITY INN CONVENTION CENTRE**

5601 Princes Highway, Traralgon 03 5173 7500

#### www.latrobeconvention.com.au

Motel and Convention Centre with one accessible room. Onsite cafe, restaurant, tennis court, pool and gym with the Traraglon Golf Club adjoining the property.



#### TRARALGON PARK LANE HOLIDAY PARK 5353 Princes Highway, Traralgon

03 5174 6749

#### www.parklaneholidayparks.com.au

Park Lane is a family fun holiday park with caravan sites and a range of cabin type accommodation. One accessible cabin is available.



## LATROBE REGIONAL GALLERY

138 Commercial Road, Morwell 03 5128 5700

#### www.latroberegionalgallery.com

Open 10.00am – 5.00pm Monday to Friday and II.00am – 4.00pm on weekends. Closed Public Holidays.

ATTRACTIONS AND EXPERIENCES

Seven gallery spaces and a sculpture courtyard showcasing an annual program of state and national touring exhibitions and permanent exhibitions. Other features include cafe, accessible toilet facilities and lift.



Commercial Road, Morwell 03 5134 3342

www.morwellrosegarden.com.au

Open daily.

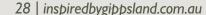
Proudly showcasing over 3000 rose bushes in four acres of manicured lawns and garden beds. Parking on street or at Latrobe City Council car park. and accessible toilets on Ann Street between Maryvale Crescent and Avondale Road. The best time 站 to view is between November and April.

#### SAILABILITY - LATROBE VALLEY YACHT CLUB

Hazelwood Pondage, Yinnar Road, Yinnar South 03 5633 2331

#### www.lvyc.org.au

Open one Friday per month. Call ahead to book. Sailability is truly "sailing for everyone". Experience the thrill of sailing on the warm waters of Hazelwood Pondage with the assistance of accessible equipment and helpful staff. KE



#### ATTRACTIONS AND EXPERIENCES

#### DINING

#### LAKE HYLAND

Mackeys Road Churchill 03 5128 5422

www.depi.vic.gov.au

Open 7 days.

Lake Hyland has five comfortable fishing platforms with disabled access, picnic shelter with electric barbeques, picnic tables, toilets, fitness station, children's playground and a walking track which encircles the lake.



#### OLD GIPPSTOWN **GIPPSLAND'S HERITAGE VILLAGE**

Lloyd Street, Moe 03 5127 3082

www.gippslandheritagepark.com.au

Open daily 10:00am to 3:00pm.

Step back in time and experience Gippsland as it once was. Check the website for events.



#### **NEWMAN PARK**

Peterkin Street, Traralgon www.visitlatrobecity.com

Within walking distance of the Latrobe Visitor Information Centre, Newman Park appeals to all ages. There is a large all ages playground and all abilities swing, (Key available 7 days, 9.00am - 5.00pm from Latrobe Visitor Information Centre 1800 621 409), a miniature steam train (which operates on the 4th Sunday of the month weather permitting), electric BBO's, park benches, toilets and ample parking.



Shop 101, Mid Valley Shopping Centre, Princes Highway, Morwell 03 5133 0777



#### ITALIAN AUSTRALIAN SPORTING AND SOCIAL CLUB

Emilio's Restaurant, 499-501 Princes Drive, Morwell 03 5134 3541

www.italianaustralianclub.com.au



#### MORWELL BOWLING CLUB

Hazelwood Road, Morwell 03 5134 3449 www.morwellbowls.com.au



#### **OG'S ON LLOYD**

Old Gippstown, Lloyd Street, Moe 03 5127 3082



#### SILKS RESTAURANT ON GEORGE

50 George Street, Moe

03 5127 7665



#### AMIGO MEXICAN RESTAURANT

7 Princes Highway, Traralgon 03 5174 9521



#### LATROBE CITY

#### LATROBE CITY

#### CAFÉ FVVIVA

Stockland Traralgon, Franklin Street entrance, Traralgon

03 5174 9455



#### DAL MONDO CAFÉ RESTAURANT

7 Post Office Place, Traralgon 03 5176 6977

www.dalmondo.com.au



#### GLUTOPIA CAFÉ AND TRARALGON ICE **CREAMERY**

Shop 4/27 Princes Highway, Traralgon 03 5174 9733



#### **GREEN OLIVE**

Shop I, 149 Argyle Street, Traralgon 03 5176 6669

www.green-olive.com.au



#### IIMIS CAFÉ

28 Seymour Street, Traralgon 03 5174 4577



#### RED ANNEX CAFÉ

Shop 4, 19-23 Seymour Street, Traralgon 03 5176 4351



#### ROYAL EXCHANGE HOTEL FAMILY BISTRO

64 Princes Highway, Traralgon 03 5174 1281

www.royalexchangetraralgon.com.au



#### TERRACE CAFÉ

Century Inn - 5 Airfield Road, Traralgon 03 5173 9400

www.centuryinn.com.au



#### **CAFE 5601**

**Quality Inn Latrobe Convention Centre** 5601 Princes Highway, Traralgon 03 5173 7500

www.latrobeconvention.com.au



#### TRARALGON BOWLS CLUB

Gwalia Street and Liddiard Road, Traralgon 03 5174 2156

www.traralgonbowls.com.au



#### TRARALGON VINEYARD RESTAURANT AND **FUNCTION CENTRE**

140 Burnets Road, Traralgon 03 5174 0557 www.traralgonvineyard.com.au




#### LITTLE PRINCE EATING HOUSE & BAR

58 Hotham Street, Traralgon 03 5174 4866 www.littleprince.net.au



## PROM COUNTRY

A leisurely 90 minute drive from Melbourne, Prom Country is renowned for its spectacular scenery, unspoilt beaches, towering forests and farm-fresh produce. Prom Country is also home to Wilsons Promontory National Park.



#### **SERVICES**

#### **ACCESSIBILITY EQUIPMENT**

Wilsons Promontory National Park Information Centre, Tidal River 03 5680 9555

www.parks.vic.gov.au

Free hire for park visitors.

A range of special equipment is available for the park accommodation at Tidal River to make your stay more comfortable. Equipment includes:

- Mobile personal hoist (Model 205EE)
- Shower commode chair
- Adjustable toilet seat raiser
- Arm & utility chair with adjustable height feature To book contact Wilsons Promontory National Park Information Centre.

#### **ALL-TERRAIN WHEELCHAIRS**

Wilsons Promontory National Park Information Centre, Tidal River 03 5680 9555

www.parks.vic.gov.au

Free hire for park visitors.

All-terrain wheelchairs, a TrailRider and beach wheelchairs are available for park visitors with significant physical disabilities to explore the great outdoors within the park. A beach access wheelchair is also available for children. You may need to bring your own bike helmet. Call ahead for details.

#### **ACCOMMODATION**

#### A FARE WITH NATURE @ PROM ROAD FARM 718 Foster Promontory Road, Foster 03 5687 1111

#### www.afarewithnature.com.au

In-house accommodation providing guests the opportunity to get back-to-nature. Relax and enjoy stunning sunrises and views. The ground floor for accommodation is accessible.

#### BELLVIEW HILL BED AND BREAKFAST

270 Soldiers Rd. Loch 03 5659 7285

www.bellviewhill.com.au

Beautiful accommodation with sweeping views of the Strzelecki Ranges. Gourmet meals utilising Gippsland produce are a speciality of Bellview Hill.

Extra accessible features can be arranged when booking.





#### **BLACK COCKATOO HOUSE**

60 Foley Rd, Yanakie 03 5687 1306

www.blackcockatoo.com

Black Cockatoo House provides stylish comfortable self-contained accessible accommodation. Located near the entrance of Wilsons Promontory National Park the house offers magnificent sea views.





**ACCOMMODATION** 

#### PROM COUNTRY

## WALKS, TRACKS AND TRAILS

#### FISH CREEK BED AND BREAKFAST

65 Old Waratah Road, Fish Creek 03 5683 2599

#### www.fishcreekbeds.com.au

Purpose built environmentally friendly facility with welcoming, experienced, multilingual hosts. One easy access suite is available with large ensuite and extra space.

#### PROM COAST HOLIDAY LODGE AND **COTTAGES**

1075 Waratah Rd. Waratah North 03 5684 1110

#### www.promcoastholidaylodge.com.au

Prom Coast Holiday Lodge is a group accommodation complex only five minutes to the beach at Waratah Bay and Sandy Point. The property features one luxury accessible lodge and cottage which sleeps up to four people.

#### SHEOAK AND WIRILDA CABINS

Tidal River, Wilsons Promontory National Park 03 5680 9555

#### www.parks.vic.gov.au

The cabins are self-contained with two bedrooms. single electric high-low bed, accessible bathroom, kitchen/living room and outside deck. One bedroom has a gueen size bed and the second bedroom has a bunk bed and a single electric high-low bed. ķέ

#### TOORA TOURIST PARK

South Gippsland Hwy, Toora 03 5686 2257

#### www.tooratouristpark.com.au

Toora Tourist Park is a four star caravan park overlooking the beautiful Wilsons Promontory National Park at the foot of the Strzelecki Ranges. One accessible cabin is available.

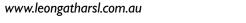




#### DINING

#### LEONGATHA RSL

Wilsons Promontory Cnr Smith St and Michael Place, Leongatha 03 5662 2747





#### **RAINBOW PALACE**

Rainbow Palace 64 Commercial St. Korumburra 03 5655 1670



#### CAFE ESCARGOT

10 Old Nichols Rd. Mirboo North 03 5668 1589 www.cafe-escargot-farmstay.com



#### HARD LOCH CAFÉ

10 Smith St. Loch 03 5659 4466



#### **FOSTER NORTH LOOKOUT**

#### South Gippsland Hwy, Foster North

ATTRACTIONS & EXPERIENCES

Foster North Lookout overlooks the stunning Corner Inlet, rolling green hills of South Gippsland to the famous Wilsons Promontory National Park. (Visitors please note that there are no accessible toilet facilities at this site. Closest accessible toilet located in Foster).



#### LYRE BIRD HILL WINERY

#### 370 Inverloch-Koonwarra Road Koonwarra 03 5664 3204

#### www.lyrebirdhill.com.au

Opening hours subject to season.

Lyre Bird Hill Winery features a welcoming cellar door with free wine tastings of cool climate red and white table wines, sparkling wines and dessert wines. Enjoy beautiful rose gardens, BBQ and picnic facilities.



#### WILSONS PROMONTORY NATIONAL PARK

Park office, Tidal River 03 5680 9555

#### www.parks.vic.gov.au

Open daily. The Prom is one of Victoria's mostloved places. At the southernmost tip of mainland Australia, it offers spectacular scenery of huge granite mountains, open forest, rainforest, sweeping beaches and coastlines. Wilsons Prom has a range of accessible beaches, accommodation options, free accessible equipment hire and facilities within the park. Accessible toilets can be found throughout Tidal River. For more information call the park office.

#### LILLY PILLY GULLY NATURE WALK

Wilsons Promontory National Park www.parks.vic.gov.au

Distance: 2.6km one way

Start and finish: Lilly Pilly Gully car park

This easy walk provides a glimpse into the Prom's forested interior, traversing heathland, eucalypt forest and a boardwalk through stands of warm temperate rainforest. After soaking up the magic of the rainforest, retrace your steps to the car park. Car parking and accessible toilets available.



#### LOO FRRN TRACK

Tidal River, Wilsons Promontory National Park 03 5680 9555

www.parks.vic.gov.au

Distance: Ikm one way.

Start/Finish: Start at the picnic area in opposite the Visitor Centre or at First Ramp on the west end of 6th Avenue. The track follows the south bank of Tidal River and provides access to the Tidal River footbridge and fishing platforms.

#### WALKS, TRACKS AND TRAILS

#### **BEACHES**

#### PROM COUNTRY

#### THE GREAT SOUTHERN RAIL TRAIL

www.visitpromcountry.com.au Distance: 58km one way

From Leongatha the trail travels through Koonwarra, Meeniyan, Stony Creek, Buffalo, Fish Creek, Foster before finishing in Toora. Work is currently underway to extend the trail 10km to Welshpool, it is anticipated to be open early 2015.

Accessible sections include:

Start: Leongatha to Koonwarra Start: Meeniyan to Stony Creek Start: Fish Creek to Lowrys Rd

Start: Foster to Toora

Accessible sections include: Start: Meeniyan to Stony Creek Start: Leongatha to Koonwarra Start: Fish Creek to Lowrys Rd



## VENUS BAY TARWIN LOWER SHARED PATHWAY

www.visitpromcountry.com.au Distance: 5km one way

Start: Venus Bay.

The pathway follows the banks of the Tarwin River Enjoy a scenic and easy walk or ride between two towns that follows the banks of the Tarwin River on a gently undulating compacted gravel

shared pathway.

# NORMAN BEACH WILSONS PROMONTORY NATIONAL PARK Tidal River, Wilsons Promontory National Park 03 5680 9555

www.parks.vic.gov.au

The Norman Beach Day visitor area is accessed by following the Main Road through the Tidal River camping and accommodation area. It consists of a large carpark, picnic tables, covered gas barbecues and an accessible toilet/shower block.



#### WELLINGTON

Two hours east of Melbourne, Wellingtor is located in the heart of Gippsland stretching from the beauty of Victoria's high country to the Ninety Mile Beach.



#### ACCESS REHABILITATION EQUIPMENT

156 York Street, Sale 1300 723 830

www.accessrehabequip.com.au

Open daily

Supplying a range of wheelchairs, walking and mobility equipment, pressure care and daily living aids.

#### **BEACH WHEELCHAIRS**

Seaspray Surf Life Saving Club Foreshore Road and Lyon Street, Seaspray 03 5146 4231

Available throughout January, Weekends and Public Holidays



#### KIDNEY DIALYSIS UNIT

Central Gippsland Health Service 155 Guthridge Parade, Sale 03 5143 8170

www.cghs.com.au

To enquire about holiday dialysis contact the friendly staff.







#### HOSPITALITY KIT

Sale Visitor Information Centre 8 Foster Street, Sale 1800 677 520

www.tourismwellington.com.au

The kit is designed to support comfort and safety of people who are deaf or hard of hearing when accessing accommodation/public venues by providing a range of accessible hearing resources available.

#### SALE MAFFRA TAXIS

(03) 5144 3278

Sale Maffra Taxis have two wheelchair accessible taxis. All taxis have Communication Access Taxi Boards.



#### **ACCOMMODATION**

#### **BLITHE SPIRIT ACCOMMODATION**

21 Wharf Street, Port Albert 03 5183 2399

www.blithespiritportalbert.com.au

B&B style wheelchair friendly accommodation on the water's edge of historical Port Albert with spectacular 270 degree views of Corner Inlet and Wilson's 站 Promontory.

#### FROG GULLY COTTAGES

2419 Rosedale/Longford Road, Longford 03 5149 7242

www.froggully.com.au

Contemporary accessible cottages offer comfortable modern accommodation with additional self-沊 contained conveniences.

#### **HOOKED INN COTTAGES -**KOOKABURRA COTTAGE

79 Old Port Foreshore Road, Port Albert 03 5183 2339

www.hookedinncottages.com.au

Kookaburra Cottage is purpose built for access and mobility, with a hard stand car park, roll in entry, more than ample circulation space, large master bedroom and accessible bathroom. 站

#### **QUEST APARTMENTS**

180-184 York Street, Sale 03 5142 0900

www.questapartments.com.au

Quest Sale offers a range of studio, one, two and three bedroom serviced apartments, each offering fully equipped kitchens and laundry.



#### **HEYFIELD ACCOMMODATION**

24 George Street, Heyfield 03 5148 2293

www.tourismwellington.com.au/heyfield/accommodation/ item/heyfield-accommodation

Offering 9 modern units. Unit 7 provides access for all, especially people with mobility disability. lust a short drive to Lake Glenmaggie.



#### LICOLA WILDERNESS VILLAGE

lamieson Road, Licola 03 5148 8791

www.licola.org.au

At the gateway to the Alpine National Park, Licola a small and attractive village beside the Macalister River. Cabins 15 and 16 provide access for all.



#### MANSI ON RAYMOND

474 Raymond Street, Sale 03 5143 0118

www.mansionraymond.com.au

Mansi on Raymond is a Georgian period village located just a 5 minute stroll away from the heart of Sale and 10 minutes from the Port of Sale.



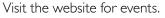
#### **ESSO BHP BILLITON WELLINGTON ENTERTAINMENT CENTRE**

100 Foster Street, Sale 03 5143 3200

www.ebbwec.com.au

Open daily

A contemporary hub for performing arts and entertainment complete with theatre, versatile meeting rooms and modern café.





#### GIPPSLAND ART GALLERY SALE

Port of Sale Civic Centre, 68 - 70 Foster Street, Sale 03 5142 3372

www.wellington.vic.gov.au/gallery

Open daily. Major exhibitions and gallery shop.



#### GIPPSLAND REGIONAL MARITIME MUSEUM

Tarraville Road, Port Albert 03 5183 2520

Opening hours subject to season.

Discover Gippsland's maritime history. The museum opened in 1976 and hosts exhibitions and displays both indoor and out.


#### GIPPSLAND VEHICLE COLLECTION

IA Sale Road, Maffra 03 5147 3223

www.gippslandvehiclecollection.org.au

Open Friday to Monday 10:00am - 4:00pm. The Gippsland Vehicle Collection Motor Museum hosts an outstanding rotating display of vehicles, including veteran, classic, transport and auto memorabilia.





#### ATTRACTIONS AND EXPERIENCES

#### WALKS, TRACKS AND TRAILS

#### LAKE GUTHRIDGE PRECINCT

Guthridge Parade, Sale www.tourismwellington.com

Relax with a picnic, barbecue, or take a stroll around the lakeside walking track. A Liberty swing is available at the east end of the park and a recharge point can be found in Aqua Energy. ķέ

#### TARRA-BULGA VISITORS CENTRE

Grand Ridge Road, Balook 03 5196 6166

www.parks.vic.gov.au

Open weekends and holidays 10:00am - 4:00pm. The Visitor Centre picnic area provides picnic tables, barbecues, a picnic shelter and accessible toilets. After lunch, enjoy one of the walks departing from ķέ the Visitor Centre.

#### TARRA VALLEY PICNIC AREA

Tarra Valley Road, Balook 03 5196 6166 www.parks.vic.gov.au

Open daily. Tarra Valley picnic area is set amongst Giant Mountain Ash and shady fronds of tree ferns.



#### PORT ALBERT SEA WALK

#### www.tourismwellington.com

Easy walk along Gippsland's oldest port established in 1841 which remains today as one of the few operating fishing villages on the Victorian coastline. ķέ Parking and accessible toilets.

#### DINING

#### **EOUUS CAFÉ AND RESTAURANT**

100 Foster Street, Sale 03 5144 3388

www.ebbwec.com.au/equus



#### **FOSTER PLACE CAFE**

21 Foster Street, Maffra 03 5147 1335

www.georgegray.org.au

Set in a beautiful garden, just off the main street of Maffra.





#### WILDFISH

40 Wharf Street, Port Albert 03 5183 2007 www.wildfish-restaurant.com.au




#### TARRA-BULGA (GUEST HOUSE) LYREBIRD CAFE 1885 Grand Ridge Road, Balook 03 5196 6141

#### www.tarra-bulga.com/lyrebird-cafe

Unique and serene, just around the corner from the Tarra-Bulga National Park Visitors Center.





## For more Gippsland holiday inspiration visit inspiredbygippsland.com.au

To help you plan your visit call us or drop into the Visitor Information Centres along the way to collect your visitor guides, local maps, book your holiday or talk to the friendly staff.

#### BAIRNSDALE VISITOR INFORMATION CENTRE

240 Main Street, Bairnsdale

1800 637 060

#### COWES VISITOR INFORMATION CENTRE

91-97 Thompson Avenue, Cowes, Phillip Island 1300 366 422



#### INVERLOCH VISITOR INFORMATION CENTRE

16 A'Beckett Street, Inverloch

1300 762 433



#### LAKES ENTRANCE VISITOR INFORMATION CENTRE

Corner Marine Parade and Esplanade, Lakes Entrance 1800 637 060

#### LATROBE VISITOR INFORMATION CENTRE

'The Old Church', Princes Highway, Traralgon 1800 621 409

#### METUNG VISITOR INFORMATION CENTRE

Shop 3, 50 Metung Road, Metung

03 5156 2969

1300 366 422

#### PHILLIP ISLAND VISITOR INFORMATION CENTRE

895 Phillip Island Road, Newhaven, Phillip Island





#### PROM COUNTRY VISITOR INFORMATION CENTRE – FOSTER

Cnr McDonald & Main Streets. Foster

1800 630 704

#### PROM COUNTRY VISITOR INFORMATION CENTRE - KORUMBURRA

South Gippsland Highway, Korumburra

1800 630 704

#### WELLINGTON VISITOR INFORMATION CENTRE - SALE

8 Princes Highway, Sale

1800 677 520

#### WONTHAGGI VISITOR INFORMATION CENTRE

I Bent Street (Corner Bass Highway), Wonthaggi 1300 854 334



This publication was produced by Destination Gippsland Ltd. Published December 2014.

Whilst the information and accessibility status in this brochure is deemed correct, the publishers accept no responsibility for supplied information, omissions or inaccuracies.



facebook.com/Gippsland

@VisitGippsland #inspiredbygippsland